

Area Planning Sub-Committee

20/00089/FUL 45 Lea Way Huntington

Existing site plan



Proposed site plan



Site elevation north



KEY PLAN - NORTH ELEVATION LONG ACCESS ROAD



SITE ELEVATION - NORTH ELEVATION ALONG ACCESS ROAD 1:100



SITE ELEVATION - NORTH ELEVATION ALONG ACCESS ROAD (AT ENTRANCE)

1 IDAIS Administration of PRO-1 LA
Tentral that description

Vincent & Brown

Note: 14 Middless part of control

1 2013 - 45 Lea Way

45 Lea Way, Hardington

Tentral

10/12/20 PLANNESS NAA MA

10012 Tentral that the state of the control

10012 Tentral that the control

1002 Tentral that the control

1003 Tentral that the control

1003 Tentral that the control

1004 Tentral that the control

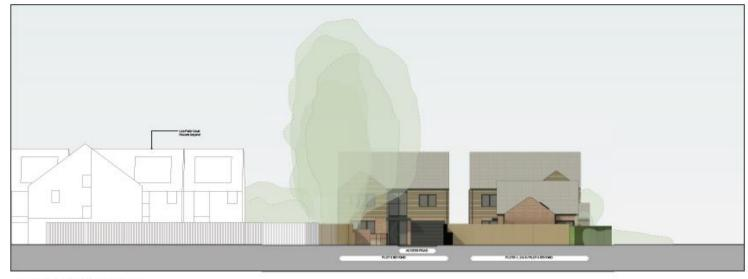
1004 Tentral that the control

1005 Tentral that the control t

Site elevation west



KEY PLAN - WEST ELEVATION 1:1000



SITE ELEVATION - WEST ELEVATION 1:100

I DILE AMERICAN MICHELLI

Vincent & Brov

North II, Middenberger (vinter) Un Ball-jame, Erfordberger, 1919. 1911

19113_45 Lea Way

45 Les Way, Huntin

Site Devection - West

Site elevation south



KEY PLAN - SOUTH ELEVATION 1:1000



SITE ELEVATION - VIEW FROM SOUTH

Since Company of the Like Treats on the Company of the Like Treats of the Company of the Like Treats of the Company of the Like Treats of the Company of th

Elevations Plot 1



PLOT 1 NORTH ELEVATION



PLOT 1 EAST ELEVATION 1:50



PLOT 1 SOUTH ELEVATION 1:50



PLOT 1 WEST ELEVATION 1:50









19113_45 Les Way 65 Les Way, Hundington make

Proposed Elevations Plot 1

04/13/20 PLANNING LT MA
150 + 2 3 A

All
Almost operation law loss on the background interest of the law of th

Plans Plot 1



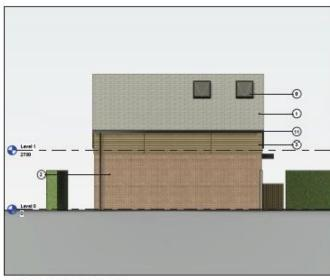
Elevations Plots 2 and 3



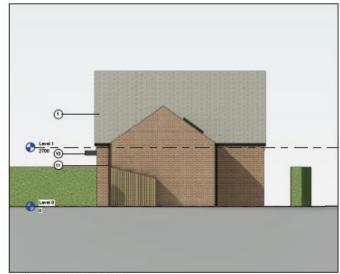
PLOTS 2 - 3 NORTH ELEVATION 1:50




PLOTS 2 - 3 SOUTH ELEVATION 1:50



PLOTS 2 - 3 EAST ELEVATION 1:50



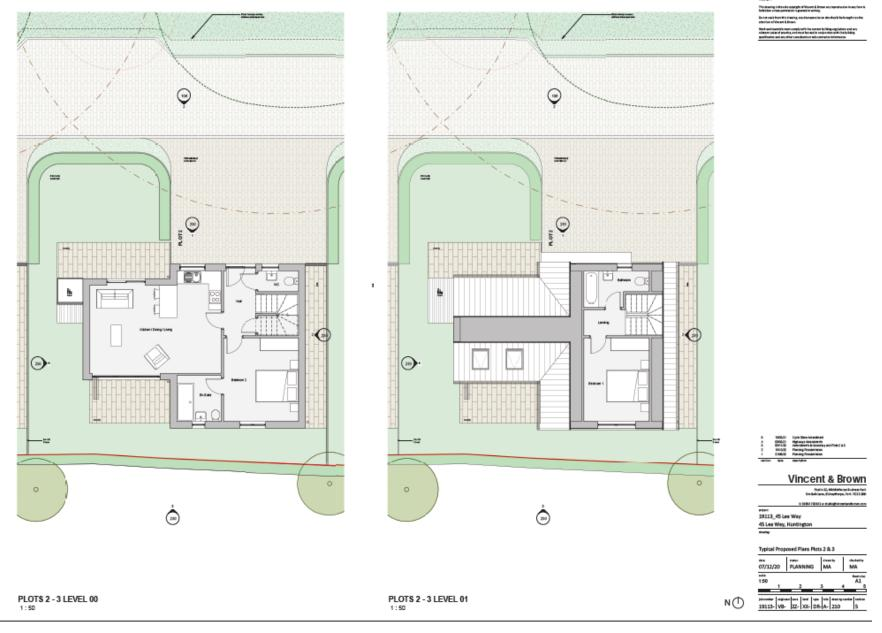
PLOTS 2 - 3 WEST ELEVATION 1:50



Vincent & Brown

19113_45 Les Way 45 Lea Way, Huntington

Plans Plot 2 and 3



Elevations Plot 4





PLOT 4 SOUTH ELEVATION
1:50



PLOT 4 EAST ELEVATION 1:50



PLOT 4 WEST ELEVATION 1:50





Proposed Plans Plot 4



Elevations Plot 5



Proposed Plans Plot 5



Vincent & Brown rober 19113_45 Lea Way 45 Lea Way, Huntington

08/17/20 PLANNING

Front of 43, 45 and 47 Lea Way



Area Planning Sub Committee Meeting - 15 April 2021

Application site viewed from field to south



Rear garden of no.45 Viewed from rear hedge



Area Planning Sub Committee Meeting - 15 April 2021